

The climate, the fuel and the land use: Long-term regional variability of biomass burning in boreal forests

Chiara Molinari, Veiko Lehsten, Olivier Blarquez, Christopher Carcaillet, Basil A.S. Davis, Jed O Kaplan, Jennifer Clear, Richard Bradshaw

▶ To cite this version:

Chiara Molinari, Veiko Lehsten, Olivier Blarquez, Christopher Carcaillet, Basil A.S. Davis, et al.. The climate, the fuel and the land use: Long-term regional variability of biomass burning in boreal forests. Global Change Biology, 2018, 24 (10), pp.4929-4945. 10.1111/gcb.14380. hal-01953920

HAL Id: hal-01953920 https://sde.hal.science/hal-01953920v1

Submitted on 22 Oct 2024

HAL is a multi-disciplinary open access archive for the deposit and dissemination of scientific research documents, whether they are published or not. The documents may come from teaching and research institutions in France or abroad, or from public or private research centers. L'archive ouverte pluridisciplinaire **HAL**, est destinée au dépôt et à la diffusion de documents scientifiques de niveau recherche, publiés ou non, émanant des établissements d'enseignement et de recherche français ou étrangers, des laboratoires publics ou privés.



The climate, the fuel and the land use: Long-term regional variability of biomass burning in boreal forests

Chiara Molinari¹ | Veiko Lehsten^{1,2} | Olivier Blarquez³ | Christopher Carcaillet^{4,5} | Basil A. S. Davis⁶ | Jed O. Kaplan⁷ | Jennifer Clear⁸ | Richard H. W. Bradshaw⁹

¹Department of Physical Geography and Ecosystem Science, Lund University, Lund, Sweden

²Department of Macroecology and Landscape Dynamics, Swiss Federal Institute for Forest, Snow and Landscape Research, Birmensdorf, Switzerland

³Département de Géographie, Université de Montréal, Montréal, Québec, Canada

⁴École Pratique des Hautes Études (EPHE), PSL Research University, Paris, France

⁵Laboratoire d'Ecologie des Hydrosystèmes Naturels et Anthropisés, UMR 5023, Université Claude Bernard Lyon 1, CNRS, ENTPE. Villeurbanne. France

⁶Institute of Earth Surface Dynamics, University of Lausanne, Lausanne, Switzerland

⁷ARVE Research SARL, Pully, Switzerland

⁸Department of Geography and Environmental Science, Liverpool Hope University, Liverpool, UK

⁹School of Environmental Sciences, University of Liverpool, Liverpool, UK

Correspondence

Chiara Molinari, Department of Physical Geography and Ecosystems Science, Lund University, Sölvegatan 12, 22362 Lund, Sweden.

Email: chiara.molinari@nateko.lu.se

Funding information

Vetenskapsrådet Linnaeus Grant LUCCI 2007-2018, Grant/Award Number: 2007-8228-54790-23; European Commission, Grant/Award Number: 2013-612645; European Research Council - COEVOLVE, Grant/Award Number: 313797

Abstract

The influence of different drivers on changes in North American and European boreal forests biomass burning (BB) during the Holocene was investigated based on the following hypotheses: land use was important only in the southernmost regions, while elsewhere climate was the main driver modulated by changes in fuel type. BB was reconstructed by means of 88 sedimentary charcoal records divided into six different site clusters. A statistical approach was used to explore the relative contribution of (a) pollen-based mean July/summer temperature and mean annual precipitation reconstructions, (b) an independent model-based scenario of past land use (LU), and (c) pollen-based reconstructions of plant functional types (PFTs) on BB. Our hypotheses were tested with: (a) a west-east northern boreal sector with changing climatic conditions and a homogeneous vegetation, and (b) a north-south European boreal sector characterized by gradual variation in both climate and vegetation composition. The processes driving BB in boreal forests varied from one region to another during the Holocene. However, general trends in boreal biomass burning were primarily controlled by changes in climate (mean annual precipitation in Alaska, northern Quebec, and northern Fennoscandia, and mean July/summer temperature in central Canada and central Fennoscandia) and, secondarily, by fuel composition (BB positively correlated with the presence of boreal needleleaf evergreen trees in Alaska and in central and southern Fennoscandia). Land use played only a marginal role. A modification towards less flammable tree species (by promoting deciduous stands over fire-prone conifers) could contribute to reduce circumboreal wildfire risk in future warmer periods.

KEYWORDS

biomass burning, boreal biome, climate variations, Holocene, land use, plant functional types

1 | INTRODUCTION

The circumboreal forest is the second largest terrestrial biome in the world, currently containing ca. 33% of the global forest cover (FAO,

2001), and the main stock of continental carbon (Scharlemann, Tanner, Hiederer, & Kapos, 2014). Fire is the primary process which organizes the physical and biological attributes of the boreal biome

over most of its range, including diversity and biogeochemistry (White Paper Science Team, 2015), although the response and pattern vary across continents and regions with important differences between North America and Eurasia (Lehsten et al., 2014; Rogers, Soia, Goulden, & Randerson, 2015). The boreal forest composition can be altered by changes in fire frequency, size, and severity (Chen, Vasiliauskas, Kayahara, & Ilisson, 2009; Johnstone, Hollingsworth, Chapin, & Mack, 2010), whereas the transformed plant cover can provide a different fuel composition that subsequently feeds new fire regimes (D'Antonio & Vitousek, 1992; Girardin et al., 2013; Higuera, Brubaker, Anderson, Hu, & Brown, 2009). Fire has also the potential to consume significant portions of the soil carbon pool and to release this carbon into the atmosphere, with consequences for greenhouse gas concentrations and thus for the global climate (Abbott et al., 2016; Bergstrom, Makela, Kankaala, & Kortelainen, 2007; Bond-Lamberty, Peckham, Ahl, & Gower, 2007).

As a result of their location at climatically sensitive high northern latitudes, the circumboreal regions have been suggested to be significantly affected by the ongoing anthropogenic global warming (IPCC, 2014), with a subsequent increase in the frequency, intensity and areal extent of fires (Flannigan, Krawchuk, Groot, Wotton, & Gowman, 2009; Soja et al., 2007). Furthermore, the occurrence of dry hot summers characterized by high pressure followed by thunderstorms without accompanying rains might increase the chance of lightning, the only natural cause of fire ignition in boreal forests (Kasischke et al., 2010; Rolstad, Blanck, & Storaunet, 2017; Stocks et al., 2003; Veraverbeke et al., 2017).

Even though these regions are still sparsely populated in comparison to other mid- and low-latitudinal ecosystems, humans have played an important role in the diversification of boreal fire regimes on the timescales of decades to centuries (Sanderson et al., 2002). The human influence has varied regionally and included slash-and-burn cultivation practices, agricultural deforestation, wood production, and intentional burning to improve grazing habitat (Drobyshev, Niklasson, Angelstam, & Majewski, 2004; Flannigan, Stocks, Turetsky, & Wotton, 2009; Niklasson & Granström, 2000). While today fire plays a minor role in European boreal forests due to aggressive fire suppression policies (Granström & Niklasson, 2008; Halme et al., 2013), North America has still huge tracts of unmanaged boreal forests that include large burned areas (Gauthier, Bernier, Kuuluvainen, Shvidenko, & Schepaschenko, 2015; Parisien, 2016).

Scientists and policy makers need a long-term view of biomass burning variability to place modern fire processes and management in a meaningful context (Girardin et al., 2013). Palaeoecological research can help elucidate the main processes of changes in biomass burning (hereafter BB) by providing records of fire occurrence at stand to regional scales and at decadal to millennial scales (Gavin et al., 2007). It can therefore offer an important reference for ecosystem-based strategies aimed at maintaining ecological processes, habitats and species (Willis & Birks, 2006). Even if the future might not resemble any time in the past (Jackson & Williams, 2004), a better understanding of processes causing the variability observed

in palaeorecords is fundamental for improving the ability to manage ecosystems during current and future environmental changes (Bergeron, Cyr, Girardin, & Carcaillet, 2010; Flessa et al., 2005). Society's perception has begun to change in boreal regions as forest policies have progressed from fire suppression to prescribed burning in order to use fire as a tool for ecosystem management (Granström, 2001; Ward & Mawdsley, 2000).

Within this context, BB in North American and European boreal forests during the last 11,000 years was reconstructed based on sedimentary charcoal records, divided into six different site clusters (Figure 1). The relative role of temperature, precipitation, plant functional types and land use on the historical geography of BB was tested by means of a statistical approach. Asian boreal forests were not taken into account due to the low persistent number of charcoal records available for this area (Hawthorne et al., 2017).

Three hypotheses were proposed (Figure 1): (H1) climate drove Holocene trends in BB in regions with the same fuel type (e.g., needleleaf/tundra dominance); (H2) climate-controlled patterns of Holocene BB were mitigated at a regional scale by trees' flammability; (H3) land use had a limited explanatory power during most of the Holocene, except for the southernmost European boreal regions concerned by farming practices. An alternative hypothesis would be that each region displays its own temporal trend under the complex effect of plant migrations, trajectories of precipitation pattern or interaction between temperature and precipitation, which control the evapotranspiration and thus fuel moisture, and biomass productivity and accumulation.

The use of a west-east northern boreal sector based on four site clusters from Alaska to northern Fennoscandia enabled testing our hypotheses with a different climatic pattern, a rather homogeneous vegetation dominated by tundra shrubs/trees and boreal needleleaf evergreen trees and an evenly low importance of land use, while a north-south European boreal sector of three site clusters from northern to southern Fennoscandia provided the opportunity to explore our hypotheses with a dataset characterized by a gradual variation in climate, a change in vegetation composition from boreal needleleaf evergreen trees in the north to boreal and cool-temperate broadleaf trees in the south, and a progressive increase towards the south of land use importance (Figure 1). This experimental design permitted a large-scale investigation of the most important biome on Earth for the linkage between fire and the carbon budget (Kasischke & Stocks, 2000).

2 | MATERIALS AND METHODS

2.1 | Records of past biomass burning activity

Charcoal data from 88 sedimentary series located within the boreal biome (a transcontinental circumpolar band situated approximately between 50°N and 70°N latitude; Figure 2 and Supporting information Appendix S1) and covering part or all of the Holocene were selected from the latest version of the Global Charcoal Database (GCD v3, Marlon et al., 2016) compiled by the Global Palaeofire

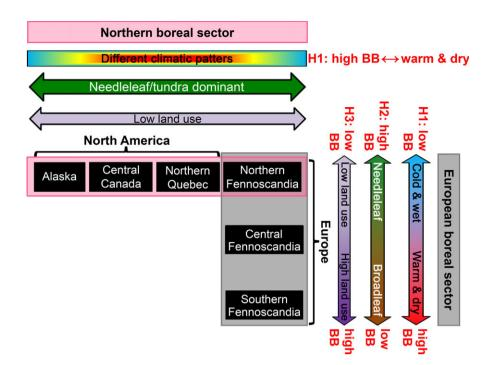


FIGURE 1 Conceptual study design based on boreal forest regions that contain sedimentary charcoal time series. Hypotheses linking biomass burning (BB) and different drivers are displayed in red

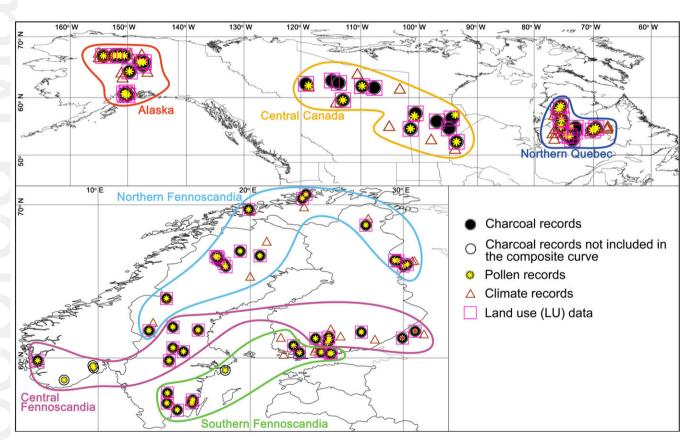


FIGURE 2 Location map of the selected charcoal (full/empty dots), pollen (yellow asterisks), climate (triangles), and land use (squares) records divided into the six site clusters selected for the present study. See Supporting information Appendix S1–S3 for details

Working Group (GPWG, www.paleofire.org) and from regional syntheses (Clear, Molinari, & Bradshaw, 2014; Molinari et al., 2013). Where multiple records (i.e., macro- and micro-charcoal data) were available from the same site, all were included in the dataset.

The good geographical coverage of charcoal records from North America and Europe provides an excellent basis for reconstructing broad-scale changes in boreal forests BB. In order to examine the spatio-temporal patterns of changes, the study region was divided into six site clusters (Figures 1 and 2): Alaska, central Canada (east of the Canadian cordillera and west of the Hudson Bay: from Northwest Territories to western Ontario), northern Quebec, northern Fennoscandia, central Fennoscandia and southern Fennoscandia. In Fennoscandia, sites are from Norway, Sweden, Finland and western Russia.

After selection, all charcoal records were first converted to a common time scale in calibrated years before present (hereafter cal yr BP), following the protocol described in Power et al. (2008) by using either the original authors' published chronology or new agedepth models created using the median calibrated radiocarbon age. All charcoal data were then transformed to influx values (CHAR, i.e., the number, area or weight of particles cm⁻² year⁻¹). In order to allow comparisons within and between charcoal records obtained from heterogeneous depositional environments and quantified with different laboratory techniques, a standardization procedure was required including a min-max rescaling of CHAR values followed by a Box-Cox transformation to homogenize the within-records variance (Power et al., 2008). Finally, a Z-score transformation was carried out using a base period most representative of the entire dataset (i.e., the interval between 4,000 and 200 cal yr BP), excluding the industrial period due to the very different trends in charcoal records (Marlon et al., 2008). Although the base period only extended to 200 cal yr BP, the majority of the charcoal records extended up to the present time (-60 yr BP, where CE 1950 = 0 yr BP). In order to reduce the influence of records with high sample resolution and to avoid data interpolation for records with a lower resolution, transformed charcoal data from each site (hereafter tCHAR) were then bootstrap re-sampled 999 times with a moving window procedure using non-overlapping bins of 50-years. Re-sampled series were then aggregated and smoothed by fitting a locally weighted regression with a 500-year half window width. Regional charcoal composite series mean and 90% confidence intervals were calculated by averaging the smoothed and bootstrapping series (Daniau et al., 2012). A smoother with a 250-year bandwidth was calculated for highlighting higher-frequency trends in the tCHAR series. Composite curves for this study were produced with the method implemented in the R (R Core Team, 2016) package paleofire (Blarquez et al., 2014).

A pairwise correlation between tCHAR Z-scores was performed to test if proximal sites had a high correlation coefficient compared with distant sites, for an estimation of the spatial dependence between Holocene trends in BB. Because each record had a different time-span and resolution, we trimmed the temporal extent for each pair of sites to the overlapping period and interpolated tCHAR Z-scores at 100 years temporal resolution.

2.2 Palaeoclimate reconstructions

Regional climate changes in boreal forests through the Holocene were reconstructed based on the literature (see Supporting information Appendix S2 for details). Mean July temperature anomalies and mean annual precipitation anomalies for North America were

provided by Viau, Gajewski, Sawada, and Fines (2006) and Viau and Gaiewski (2009), while Mauri, Davis, Collins, and Kaplan (2015) provided pollen-based quantitative reconstruction of summer (JJA) temperature and precipitation anomalies for the European sites. All authors used the Modern Analogue pollen-climate calibration Technique (MAT, Overpeck, Webb, & Prentice, 1985; Guiot, 1990) for their reconstructions and included a series of sensitivity tests and quality control checks. Confidence intervals were estimated based on the transfer function uncertainties (for more information see Viau et al., 2006 and Mauri et al., 2015 in Supporting information). For North America, modern pollen data were derived from the Brown University dataset (Avizinis & Webb, 1985) and fossil pollen data were compiled from the North American Pollen database (NAPD). For the European sites, surface samples were obtained from the European Modern Pollen Database (EMPD) and fossil pollen data were compiled from the European Pollen Database (EPD). Chronological control was based on individually fitted age-depth models created for each pollen time series based on a calibrated radiocarbon time-scale. Radiocarbon dates were calibrated using the INTCAL98 (Stuiver et al., 1998) for North American series and the ox-CAL3.5 program (Bronk Ramsey, 2001) for the European pollen time

For this study, palaeoclimate data were expressed as standardized deviation (*Z*-scores) from the mean values for the period between 4,000 and 200 cal yr BP. Only climate records located <200 km away from a selected charcoal record were taken into consideration (Figure 2). Composite time series were then created by averaging across all selected sites in each sector and cluster, with a resolution of 100 years (Figure 3). Chronological uncertainties were within the range of radiocarbon dates' uncertainties used to establish the age-depth models for each individual record. The decreasing site density in older periods resulted in less confident reconstructions during the early Holocene.

2.3 | Reconstruction of land use

The Kaplan & Krumhardt anthropogenic land cover change scenario (KK10, Kaplan et al., 2011) was used to estimate the importance of land use (hereafter LU) on BB between 8,000 cal yr BP and the present time at each selected site (Figure 2). KK10 estimates the spatial and temporal pattern of anthropogenic land cover change on the basis of population and properties of the physical environment, employing an empirically derived nonlinear model to quantify the relationship between population density and LU. The environmental variables controlling the spatial pattern of LU (climate, soil type and slope) represent the 20th century conditions and are static in time. LU represents land primarily used for agriculture and animal production (pasture and open rangelands), and occurs only where climate and soil properties support these uses (Kaplan, Krumhardt, & Zimmermann, 2009). For this reasons, although we acknowledged that hunter-gatherers/foragers were widely distributed across Northern Hemisphere high-latitudes in the early Holocene and that these people might have used fire as an important part of their hunting and

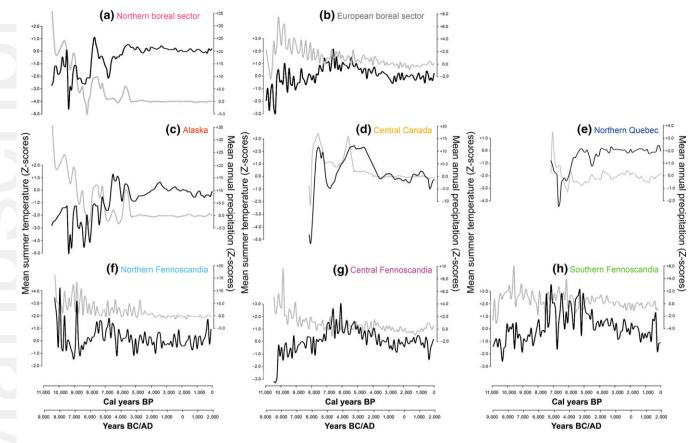


FIGURE 3 Pollen-based reconstruction of mean July/summer temperature (black line) and mean annual precipitation (grey line) values for the northern boreal sector (a), the European boreal sector (b), Alaska (c), central Canada (d), northern Quebec (e), northern Fennoscandia (f), central Fennoscandia (g), and southern Fennoscandia (h). Original data for (a), (c), (d), (e) by Viau et al. (2006) and Viau and Gajewski (2009); for (b), (f), (g), (h) by Mauri et al. (2015)

gathering strategy, LU in the boreal biome was assumed to be insignificant before 8,000 BP. Furthermore, since the KK10 scenario neither considers rangelands for subarctic animals (e.g., reindeers) nor managed forests among the land uses, LU in the boreal biome is constrained to the warmer parts of the region. For this study, we generated composite LU time series by averaging across all pixels colocated with the selected charcoal records in each sector and cluster, with a temporal resolution of 100 years (Figure 4).

2.4 Reconstruction of vegetation composition

For an estimation of major changes in vegetation composition through time, fossil pollen data available from the same site or from a site located not more than 100 km away from a charcoal record (Figure 2) were extracted from the *Neotoma* database (www.neotomadb.org) or from the literature by digitizing the published diagrams using the program DATA MUGGER 1.1 (Jones, 2011; see Supporting information Appendix S3 for more information). Mean pollen percentages at 1,000 years intervals were calculated for each selected site. In our analyses, chronological uncertainties were within the range of radiocarbon dates' uncertainties used to establish the age-depth models for each individual record.

Pollen percentages threshold values proposed by Davis and Jacobson (1985), Davis, Schwartz, and Woods (1991), Lisitsyna, Giesecke, and Hicks (2011) and Pardoe (2001) were used to establish the presence of a particular species within approximately 50 km from the study site on the basis of its pollen proportion in the sediment (Supporting information Appendix S4: Table S1). For each taxon, pollen percentages below the threshold values were not taken into consideration. Corrections factors were then applied in order to achieve a closer approximation to vegetation cover (Supporting information Appendix S4: Table S2). For the calculation of the correction factors we followed Binney, Gething, Nield, Sugita, and Edwards (2011). This method is a simplification of the REVEALS model (Sugita, 2007) that takes into account the different production and dispersal of pollen among taxa. As a final step, the percentage cover of different plant functional types (hereafter PFTs, Table 1) was calculated for each single site taken into consideration. Taxa division in different groups of PFTs followed Prentice, Guiot, Huntley, Jolly, and Cheddadi (1996) and Williams, Summers, and Webb (1998). In order to visualize long-term changes in North American and European boreal forest PFTs, eight time series were then created by averaging across all selected sites in each sector and cluster with a 1,000 years temporal resolution.

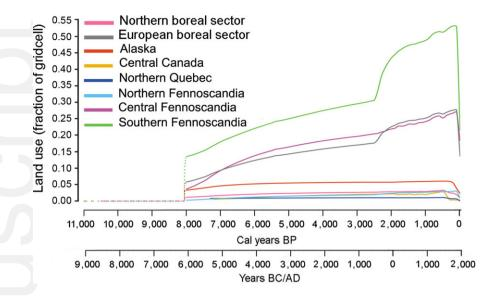


FIGURE 4 Composite time series of Holocene land use based on the KK10 scenario (Kaplan et al., 2011)

2.5 Statistical analyses of proxy time series

The R package relaimpo provides several metrics for assessing the relative importance of predictors in linear models (Grömping, 2006). For our analyses, we firstly used the relaimpo package to calculate the importance of climate variability (mean July [for North America] or summer [for Fennoscandia] temperature anomalies and mean annual precipitation anomalies) and LU on BB over the Holocene (expressed as tCHAR Z-scores). The choice of using a linear model instead of a more elaborate technique was mainly due to its high interpretability (most users are acquainted with this technique). Furthermore, the (relatively low) amount of data did not allow using a more advanced method (i.e., GAM, which would have required an explicit estimation of distributions). In this case, all the data were expressed as standardized deviations (Z-scores) from the mean values over the period between 4,000 and 200 cal yr BP. For each sector and cluster, the analyses were performed by comparing the previously constructed composite time series (Figures 3 and 4) with the charcoal composite curves (Figure 6), with a temporal resolution of 100 years.

In a second step, we used the *relaimpo* package to estimate the relative importance of changes in major vegetation cover expressed as PFTs groups on Holocene BB. In this case, due to the lower temporal resolution (i.e., 1,000 years) and the consequent lower data availability, the analyses were not performed on composite time series. Here we compared mean tCHAR Z-scores and mean percentage

TABLE 1 Plant functional types (PFTs) and pollen taxa assigned to them (after Prentice et al., 1996; Williams et al., 1998)

Plant functional type definition	PFT	Plant taxa/pollen types
Boreal needleleaf evergreen trees	NE	Abies, Picea, Pinus, Thuja
Boreal needleleaf/broadleaf deciduous trees/shrubs	NBD	Alnus, Betula, Larix, Populus, Salix
Boreal evergreen shrubs	ES	Ericaceae, Juniperus
Cool temperate broadleaf trees	ТВ	Carpinus, Corylus, Fraxinus, Quercus, Tilia, Ulmus

cover of different PFTs at 1,000 years intervals, by grouping together the sites included in the same sector or cluster.

To select the "optimal" model given all possible sets of predictors, we used the Akaike's information criterion (AIC) values (Akaike, 1973). AIC incorporates both model fit and model complexity, with more complex models being penalised relative to simpler ones; better models have lower AIC values relative to others in the same candidate set (Anderson, 2008; Zuur, Ieno, Walker, Saveliev, & Smith, 2009). Given the small number of predictors, we generated all possible models and the one with the lowest AIC value was selected. In case of two correlated predictors, this method chose the one which resulted in a better model.

As we performed multiple tests based on the same dataset, we increased the rate of type I error. To control this error rate, we thus adjusted the p-values by using the Holm-Bonferroni correction (Holm, 1979), a standard procedure which incrementally decreases the α levels to reach significance.

Since our datasets were a set of composite curves or a set of PFTs percentages with the related tCHAR Z-scores per site, some of the covariates were unavoidably correlated to some extent with each other and this questioned the levels of the p-values. This has been further considered in Supporting information Appendix S5. Despite methodological difficulties, the use of the AIC allowed the selection of the model with the highest information content and the removal of variables that were correlated to another covariate but that did not increase the model's performance. However, during the evaluation of our results it has to be kept in mind that—to some degree—it was impossible to avoid violating the assumption of independence between covariates.

3 | RESULTS

3.1 | Holocene trends in boreal forests biomass burning

The pairwise correlation analysis performed between tCHAR Z-scores (Figure 5) did not show higher correlation coefficients

between proximal sites compared to distant sites. It was thus possible to discard a spatial dependence between Holocene trends in BB.

The composite charcoal curves (Figure 6) documented the changing spatial and temporal patterns in North American and European boreal forests BB during the Holocene. The reconstruction of BB across each selected sector and cluster showed different trajectories during the recorded time span.

After a minimum ca. 10,000 cal yr BP (with large uncertainties), the northern boreal sector (Figure 6a) was characterized by a general increase in BB until ca. 5,500 cal yr BP. A plateau was registered between 5,000 and 2,000 cal yr BP, followed by a decrease ca. 1,500 cal yr BP. Since this period onwards BB rose again, with maximum values during recent times.

The European boreal sector (Figure 6b) showed low but increasing values of BB at the beginning of the Holocene (a time characterized by high uncertainties). After a peak at 10,500 cal yr BP, a minimum was reached ca. 9,700 cal yr BP. Then BB increased until 7,500 cal yr BP. The following 5,000 years were characterized by values below the long-term mean. Since 1,000 cal yr BP, BB increased continuously, reaching a maximum at the present time.

Regarding the clusters, in Alaska (Figure 6c) BB was characterized by low values during the early Holocene, with a minimum ca. 10,000 cal yr BP. A monotonic increase was recorded throughout the whole Holocene, until a first maximum ca. 2,100 cal yr BP. The last 250 years showed a sharp rise in BB.

Due to the late retreat of the Laurentide Ice Sheet cover in central and eastern Canada (Dyke, 2004), charcoal records from these regions only spanned the last 8,300 and 7,300 cal yr BP, respectively. BB in central Canada (Figure 6d) was low during the period 8,300–7,200 cal yr BP. Then it reached a maximum between 6,400 and 5,400 cal yr BP. The following millennium was marked by a decrease, with a minimum at 4,000 yr BP. BB remained low until 1,500 cal yr BP, and increased slightly during the last 1,000 years.

In northern Quebec (Figure 6e), BB was low at the beginning of the recorded period, while an increase began from 6,600 cal yr BP, with a maximum between 6,200 and 4,800 cal yr BP (with large uncertainties). Then BB decreased to attain a plateau during the period 4,500–1,500 cal yr BP. Since 1,500 cal yr BP, BB decreased again, reaching a minimum ca. 200 cal yr BP. A rise was recorded in the last ca. 150 years.

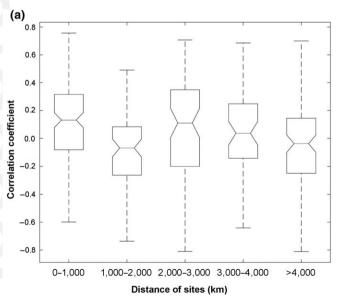
In northern Fennoscandia (Figure 6f), BB was characterized by low values (with large uncertainties) at the beginning of the Holocene. Then BB progressively increased, reaching a peak ca. 8,000 cal yr BP. After that, the composite charcoal curve showed low values between 7,500 and 5,500 cal yr BP. Despite some oscillations, from this time onwards BB presented a progressive increase and reached maximum values during recent centuries.

In central Fennoscandia (Figure 6g), the composite charcoal curve showed high and low values during the early Holocene. A minimum was reached ca. 9,700 cal yr BP and a maximum ca. 8,700 cal yr BP, both with large uncertainties. After that BB presented a monotonic but slight decrease, remaining below the long term mean until 2,500 cal yr BP. Since 1,700 cal yr BP, BB was marked by an important increase, with a maximum at the present time.

BB in southern Fennoscandia (Figure 6h) oscillated between 11,000 and 4,000 cal yr BP (with large uncertainties), with two maxima ca. 9,000 and ca. 7,500 cal yr BP, and three minima ca. 8,300, ca. 6,500, ca. 4,000 cal yr BP. Since this last minimum onwards, BB started to progressively increase, with a maximum ca. 300 cal yr BP. A downturn was recorded during the last 250 years.

3.2 | Biomass burning vs. climate and land use

For each sector and cluster, the AIC models were tested with various sets of climatic (mean July [for North America] or summer [for Fennoscandia] temperature and mean annual precipitation) and land



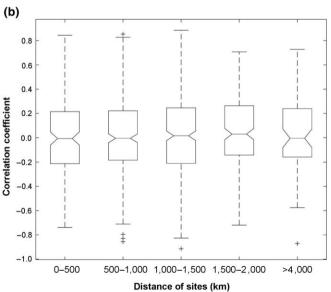


FIGURE 5 Pairwise correlations (*r*-values) of tCHAR Z-scores with respect to distance classes between sites across North American (a) and European (b) boreal forests

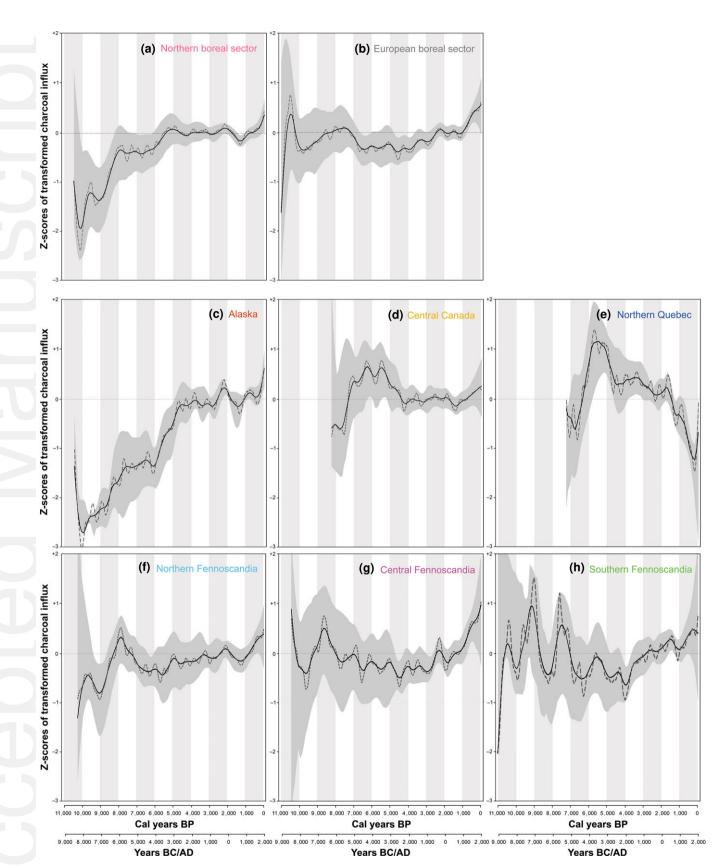


FIGURE 6 Reconstruction of boreal forests biomass burning over the Holocene for the northern boreal sector (a), the European boreal sector (b), Alaska (c), central Canada (d), northern Quebec (e), northern Fennoscandia (f), central Fennoscandia (g), and southern Fennoscandia (h). The composite curves have been smoothed using a 250- (dashed line) and a 500-year (black line) window half width, respectively. Grey shading represents the 90% bootstrap confidence intervals from the 500-years smoothing window per 1,000-years bootstrap analysis

use (LU) combinations. The model with the smallest AIC score (i.e., the "optimal model") was selected as the most appropriate in explaining the regional variation in BB during the Holocene.

The results (Figure 7; Supporting information Appendix S6: Table S1) showed that, in the northern boreal sector, BB was mainly related to mean July/summer temperature (positively) and to mean annual precipitation (negatively), while in the European boreal sector BB tended to significantly increase during periods characterized by low annual precipitation, and *vice versa*.

At the cluster level, mean July/summer temperature was correlated with multimillennial BB variability in Alaska (positively), central Canada (positively), and in central Fennoscandia (negatively). Additionally, the analyses underlined the general negative relationship

between mean annual precipitation values and BB in Alaska, northern Quebec, and in northern Fennoscandia. A positive relationship between long-term trends of BB and LU was identified only in southern Fennoscandia. Attributed to the fact that the models for the European boreal sector and for southern Fennoscandia were not significant when corrected for multiple testing, these results have to be cautiously considered.

3.3 | Holocene trajectories of plants functional types

Reconstructions of changes in major boreal forest composition based on PFTs in North America and Europe showed different trajectories

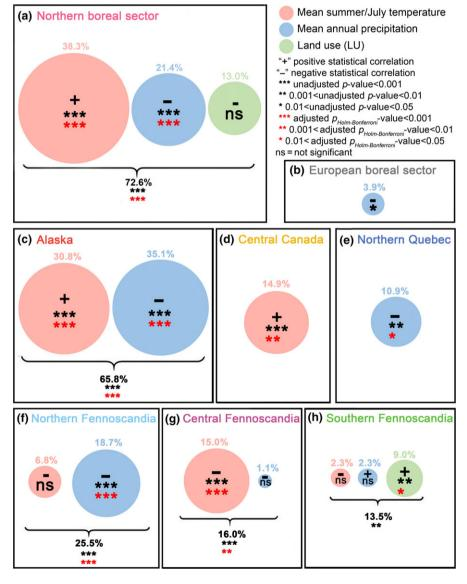


FIGURE 7 Best-fitted models according to the AIC and results of the relative importance analysis of climate and land use (LU) on biomass burning over the Holocene for the northern boreal sector (a), the European boreal sector (b), Alaska (c), central Canada (d), northern Quebec (e), northern Fennoscandia (f), central Fennoscandia (g), and southern Fennoscandia (h). The significance values, the direction of the relationship and the proportion of variance explained by each predictor are indicated. Detailed information is given in Supporting information Appendix S6: Table S1

during the Holocene (Figure 8). Despite that, the common pattern was the increase in boreal needleleaf evergreen trees (NE), except for central Canada where the values remained rather steady since 8,000 cal yr BP.

The northern boreal sector (Figure 8a) was dominated by needle-leaf/broadleaf deciduous trees/shrubs (NBD) during the early and mid-Holocene, while—since 4,500 cal yr BP—this PFT was progressively replaced by NE. Low amounts of boreal evergreen shrubs (ES) were present during the whole time period recorded, with a maximum during the last millennia.

The European boreal sector (Figure 8b) was dominated by NBD between 11,000 and 10,000 cal yr BP. After this period onwards, NE was the main functional type. ES and cool temperate broadleaf trees (TB) were present throughout the whole Holocene. ES were characterized by a peak at the beginning Holocene and by a monotonic increase since 4,000 cal yr BP, while TB reached a maximum

between 7,000 and 6,000 cal yr BP and then progressively decreased until the present time.

At the cluster level, in Alaska (Figure 8c) the entire Holocene was characterized by the dominance of NBD, in this case mainly shrubs and trees species typical of tundra vegetation. The early Holocene was dominated by *Betula*, *Salix* and *Populus*, with little abundance of NE (*Picea glauca*). During the following millennium, *Alnus* progressively replaced *Populus*, and *Picea mariana* immigrated into the area. From 6,000 cal yr BP onwards there was an increase in NE (*Picea mariana* and *P. glauca*) in a landscape always dominated by NBD (mainly *Betula* and *Alnus*). During the last 2,000 years the presence of ES (Ericaceae) was also recorded, but with low percentages.

Central Canada (Figure 8d) was dominated by NE during the entire period taken into consideration. While until 5,000 cal yr BP the forest cover was mainly composed by *Picea glauca* and *Pinus*, from this time onwards *Picea mariana* progressively substituted *P*.

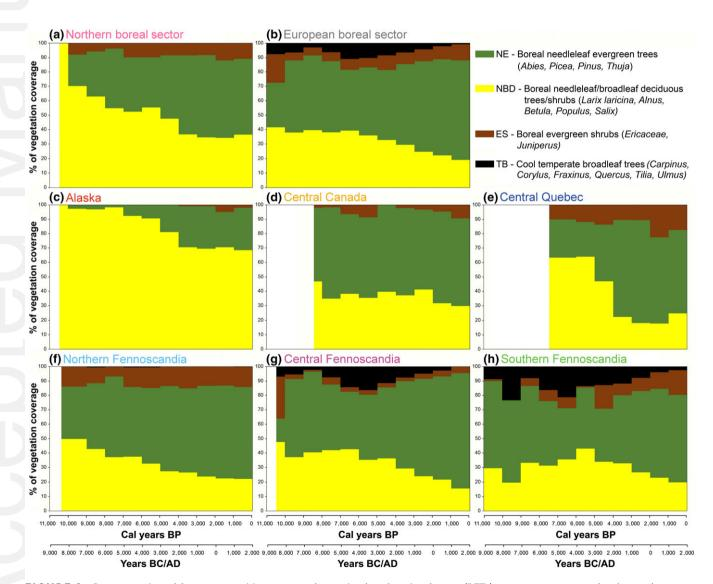


FIGURE 8 Reconstruction of forest composition expressed as main plant functional types (PFTs) percentage coverage for the northern boreal sector (a), the European boreal sector (b), Alaska (c), central Canada (d), northern Quebec (e), northern Fennoscandia (f), central Fennoscandia (g), and southern Fennoscandia (h) based on pollen data. Time series were created by averaging across all selected sites in each sector and cluster

glauca. The presence of NBD (Alnus and Betula) was relatively low but constant throughout the Holocene, with a small decrease during the last two millennia. Between 5,000 and 7,000 cal yr BP and during the last 1,000 years ES (Ericaceae) increased.

In northern Quebec (Figure 8e) NBD (Betula and Alnus) dominated the forest cover between 7,300 (i.e., the beginning of the recorded period) and 5,000 cal yr BP. Since this period onwards the landscape was characterized by the dominance of NE (mainly Picea mariana). ES (mainly Ericaceae) were recorded throughout the entire recorded time frame, but with low percentages compared to other PFTs.

In Northern Fennoscandia (Figure 8f) the entire Holocene was dominated by NE (mainly *Pinus* and, during the last 4,000 years, *Picea*). Despite some oscillations, a monotonic increase was recorded both in NE and ES (dominated by Ericaceae, with low percentages of *Juniperus*). NE reached a maximum around 1,000 cal yr BP, and then slightly decreased. A constant decline in NBD (mainly *Betula*) was observed.

In central Fennoscandia (Figure 8g) the early Holocene was characterized by the dominance of NBD (mainly *Betula* and *Salix*, with small abundance of *Populus*), followed by ES (Ericaceae, with low percentages of *Juniperus*), NE (*Pinus*) and TB (*Corylus* and *Ulmus*). Since 10,000 cal yr BP NE (*Pinus* before 7,000 cal yr BP, and *Pinus* and *Picea* afterwards) started to increase, reaching a maximum during the present time (dominated by *Picea*, with less *Pinus*). In comparison, NBD (mainly *Betula* and *Alnus* with little abundance of *Populus*) and ES constantly decreased throughout the Holocene, with just a small increase in ES during the last millennium. TB (mainly *Corylus* and *Tilia*) were characterized by low percentages during the entire Holocene, with a maximum between 6,000 and 5,000 cal yr BP.

Between 11,000 and 6,000 cal yr BP southern Fennoscandia (Figure 8h) was dominated by NE (*Pinus*), followed by NBD (mainly *Betula* with small percentages of *Alnus*), TB (mostly *Corylus* and *Quercus*) and ES (Ericaceae with low amounts of *Juniperus*). The subsequent two millennia were characterized by a decrease in NE (*Pinus* with less abundance of *Picea*), and NBD (*Betula*, *Alnus* and *Populus*) dominated the forest cover. During this period TB decreased, while ES increased. Since 4,000 cal yr BP onwards NE rose again, with a maximum at the present time (dominated by *Pinus*, with *Picea*). During the last millennium TB (mainly *Quercus* and *Corylus*) reached their minimum, while a peak was recorded in ES (Ericaceae).

3.4 Biomass burning vs. plant functional types

For each sector and cluster, the AIC models were tested with various sets of PFTs combinations and the model with the smallest AIC score (i.e., the "optimal model") was selected as the most appropriate in explaining the regional variation in BB during the Holocene.

The results (Figure 9; Supporting information Appendix S6: Table S2) showed that in the northern boreal sector Holocene BB was negatively correlated to the presence of needleleaf/broadleaf deciduous trees/shrubs (NBD) and positively correlated to the occurrence of evergreen shrubs (ES). In the European boreal sector BB tended to significantly increase during periods characterized by a higher percentage of needleleaf evergreen trees (NE) and ES.

At the cluster level, NE were positively related with multi-millennial variability of BB in Alaska, and in central and southern Fennoscandia. This relationship also existed for central Canada but due to the fact that the model was not significant when corrected for multiple testing—this result has to be prudently considered. Furthermore, BB tended to be higher during periods characterized by a higher proportion of ES in northern Fennoscandia, although the model was not significant when corrected for multiple testing. No correlation between long-term trends of BB and changes in vegetation composition was found in northern Quebec.

4 DISCUSSION

The present study of Holocene boreal forests biomass burning has taken into consideration a broad spatial and temporal scale, and has explored the linkages between fire and climate components, fuel type and anthropogenic land cover change by means of a statistical approach. By considering six different site clusters and two different sectors, our results have underlined the spatial and temporal variability in BB existing within the boreal biome and have allowed a better understanding of the most important processes responsible for main changes in fire activity in these regions. However, additional high-resolution analyses of charcoal series from regions inadequately represented by the present dataset (i.e., most of all, Asia) are needed. It is in fact obvious that, despite the small amounts of data presently included in the GCD v3 from these areas (Hawthorne et al., 2017), fire in Asian boreal forests has major ecosystem and global environmental consequences by contributing to the global carbon budget.

4.1 | Functional role of climate on biomass burning

4.1.1 Northern boreal sector

Warmer summers and/or drier conditions were generally associated with higher BB in this sector during the Holocene. However, not all clusters presented the same relation to climatic components. While in Alaska both high summer temperature and low annual precipitation explained variations in BB, in northern Quebec and in northern Fennoscandia dryness seemed to be a prerequisite for increasing BB. In comparison, in central Canada—that is a dry area—only temperature drove BB, whatever the precipitation trend (generally low). This non-uniform behaviour of the relationship between climate components and BB was previously reported in a global investigation of changes in boreal fire activity during the 20th century (Girardin et al., 2009). The functional role of precipitation highlighted by our analysis differs substantially from the conclusions reached by Daniau et al. (2012), indicating a global millennial scale effect of temperatures since the Last Glacial Maximum. In boreal ecosystems (basically characterized by cold climate conditions with a rather short fire season) precipitations strongly affected BB, with the exception of dry regions. Temperature (not necessarily with higher values) acted as a secondary climatic driver if dryness was supported by arctic cold air masses (Carcaillet & Richard, 2000).

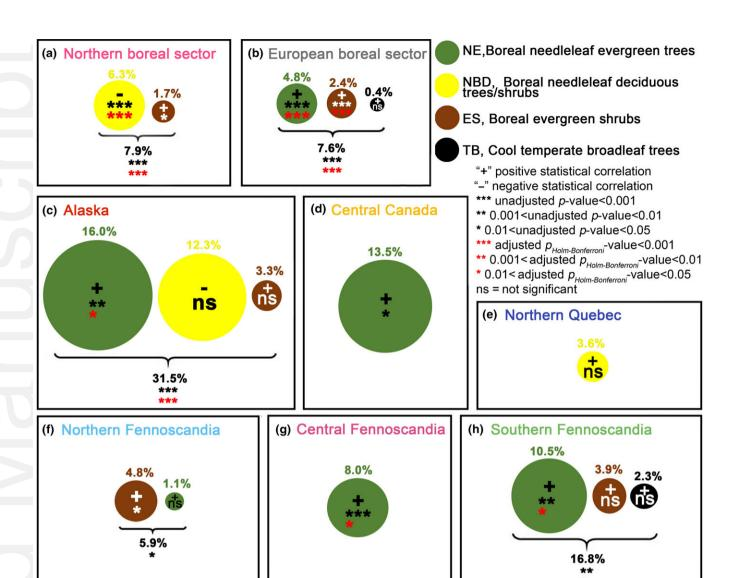


FIGURE 9 Best-fitted model according to the AIC and results of the relative importance of changes in different plant functional types (PFTs) on biomass burning over the Holocene for the northern boreal sector (a), the European boreal sector (b), Alaska (c), central Canada (d), northern Quebec (e), northern Fennoscandia (f), central Fennoscandia (g), and southern Fennoscandia (h). The significance values, the direction of the relationship and the proportion of variance explained by each predictor are indicated. Detailed information is given in Supporting information Appendix S6: Table S2

4.1.2 | European boreal sector

BB was chiefly controlled by mean annual precipitation values in northern Fennoscandia (negative relationship) and by mean summer temperatures in central Fennoscandia (negative relationship), while climatic conditions were not significant statistical drivers in the southernmost areas. The low BB during the early Holocene in the northern regions was likely to be the result of the stronger flow of moist and warm Atlantic air masses into this area until ca. 9,000 cal yr BP (Hammarlund, Barnekow, Birks, Buchardt, & Edwards, 2002). The following increase in BB benefitted from dry summers registered between 8,500 and 6,500 cal yr BP (Rosén, Segerström, Eriksson, Renberg, & Birks, 2001; Seppä & Birks, 2001), while the wetter conditions during the following 4,000 years (Calvo, Grimalt, & Jansen, 2002; Kultti, Mikkola, Virtanen, Timonen, & Eronen, 2006) were

associated with a decrease in BB. The negative correlation between Holocene BB and summer temperatures in central Fennoscandia was probably connected to changes in fuel type that offset the influence of climate, as already suggested by Brown and Giesecke (2014).

4.2 | Functional role of fuel type on biomass burning

4.2.1 Northern boreal sector

Although a strong negative correlation was underlined between boreal needleleaf/broadleaf deciduous trees and shrubs (NBD) and Holocene BB for this sector, at the cluster level the results were rather different.

In particular, long-term BB activity in Alaska was explained by changes in boreal needleleaf evergreen trees (NE), mainly dominated

by *Picea mariana* with small amounts of *Picea glauca*. Previously site-specific studies (Brubaker et al., 2009; Higuera et al., 2009; Lynch, Clark, Bigelow, Edwards, & Finney, 2003) supported this observation, documenting an increase in fire activity in association with the east-west migration of the highly flammable *Picea mariana*, regardless of the specific time of its increase during the Holocene (Hu et al., 2006).

NE also showed a positive correlation with BB in central Canada, but there the strength of the relationship was limited. In this region, the progressive replacement of the tundra vegetation with *Picea glauca*, *P. mariana*, and *Pinus banksiana* during the early and mid-Holocene probably caused a rise in BB by providing more flammable fuel, whatever the f composition. Instead, the decline in *Picea mariana* and *Pinus banksiana* around 5,500 BP and 2,000 BP led to a decrease in BB.

In accordance with previous site-specific investigations (Carcaillet et al., 2001; Carcaillet, Richard, Bergeron, Fréchette, & Ali, 2010), our PFTs-based study indicated that there was no significant correlation between plant cover and BB in northern Quebec. This observation contrasts with studies reporting higher BB when the landscape was dominated by fire-prone conifers such as *Picea mariana* and *Pinus banksiana*, although this relationship was prevalent in the boreal mixed-wood forest, an area not explored here (Blarquez et al., 2015; Girardin et al., 2013).

Finally, as a resulting effect of burning on the expansion of postfire shrubs, boreal evergreen shrubs (ES) showed a positive relationship with BB in northern Fennoscandia.

4.2.2 | European boreal sector

Generally speaking, the main PFT that contributed to the mitigation of the climate effect on BB in this sector during the Holocene was the needleleaf evergreen trees (NE), followed by the evergreen shrubs (ES).

In southern Fennoscandia the linkage between NE (dominated by *Pinus*) and BB (partly confounded by the occurrence of anthropogenic fires) is supported by traditional ecological knowledge, suggesting that *Pinus sylvestris* is a shade-intolerant species normally favoured by moderate burning (Zackrisson, 1977). Furthermore, previous observations by Bradshaw, Lindbladh, and Hannon (2010) and Greisman and Gaillard (2009) documented an expansion of conifers and the simultaneous increase of fire activity in this region.

For central Fennoscandia this NE-BB correlation was already proposed by Brown and Giesecke (2014). During the early and mid-Holocene, in fact, the forests had a greater deciduous component, switching to needleleaf evergreen composition since ca. 3,000 BP, with a positive effect on burning. It is not clear if increasing fire activity linked to *Pinus* and *Picea* facilitated their dominance by feedbacks, or if the higher abundance of these two species altered the amount of cool temperate broadleaf trees (TB) that started to decrease afterwards. As the fire regime remained stable during this period, PFTs occurrence did not depend solely on fire pattern. However, given that the climate was cooler and moister during the late Holocene (Bakke, Lie, Dahl, Nesje, & Bjune, 2008; Hammarlund,

Björck, Buchardt, Israelson, & Thomsen, 2003; Seppä, Bjune, Telford, Birks, & Veski, 2009) albeit burning activity increased gently until now, it seems more plausible that, as the amount of thermophilous vegetation decreased and conifers profited from the lack of competition, this contributed to increase the overall flammability of forests.

In northern Fennoscandia, where NE were dominant since the deglaciation, their variation had no effect. Here, ES alone acted as a major driver of BB. This is consistent with existing ecological understanding, which suggests that the regeneration of Ericaceae is often stimulated by fires (Bradshaw et al., 2010).

4.3 Influence of land use on biomass burning

4.3.1 Northern boreal sector

In accordance with other studies (Blarquez et al., 2015; Carcaillet, Bergman, Delorme, Hornberg, & Zackrisson, 2007; Marlon et al., 2013), our statistical analyses did not highlight a significant relationship between land use and BB in any of the northern boreal forests clusters. However, we did not rule out the potential influence of first American nations on local fire activity in North America before the European colonization and the impact of the first settlements since the 19th century (Blarquez et al., 2018; Fastie, Lloyd, & Doak, 2002; Natcher et al., 2007; Weir, Johnson, & Miyanishi, 2000), as well as the anthropogenic use of fire between the 18th and the 20th centuries in northern Fennoscandia (Aakala et al., 2018; Granström & Niklasson, 2008; Segertröm, Bradshaw, Hörnberg, & Bohlin, 1994; Zackrisson, 1977).

4.3.2 European boreal sector

Land use primarily controlled changes in BB in southern Fennoscandia during the Holocene. Previous studies (Lagerås, 2000; Lindbladh, Niklasson, & Nilsson, 2003; Olsson et al., 2010) suggested that, since ca. 3,500 BP, people started to promote fires by means of slash-and-burn cultivation and forest pasture burning. Additionally, the decreasing BB from the mid-1700s onwards has been explained by a cessation of the use of fire as a land management tool, increased value of timber resources and by active fire suppression (Wallenius, 2011).

For central Fennoscandia, it is possible that past fire dynamics were partly or locally due to human activities. Evidence for anthropogenic influence on fire regime since Medieval times has been proposed before (Alenius, Mikkola, & Ojala, 2008; Pitkänen, Huttunen, Jungner, & Tolonen, 2002; Segerström & Emanuelsson, 2002). However, our analysis failed to identify a statistically significant correlation between land use and BB at millennial time scales. This could be due to the difficulty in modelling past population densities, or to a weak importance of human impact on central Fennoscandian fire regime when the entire Holocene was considered.

Finally, our results supported Carcaillet et al. (2007) indicating that humans did not play a significant role in shaping northern Fennoscandian fire regime.

To conclude, although at millennial time scale different drivers of biomass burning can be strongly intercorrelated (i.e., climate and land use affect vegetation changes and their relationships with fire activity and, simultaneously, fuel composition, sometime controlled by human activities, has effects on the interplay between climate and BB), the results presented in this large-scale analysis support our initial hypotheses. Temperature and/or precipitation drove millennial-scale biomass burning in boreal region with a similar fuel type (H1). In particular, in dry areas, an increase in temperature better explained changes in BB, while in wetter regions low precipitation was the main driver. This pattern was mitigated by the relative abundance of evergreen or deciduous trees/shrubs (H2), with the evergreen needleleaf component normally increasing BB activity. In view of a future warmer climate, we thus suggest that a reduction of wildfire could be reached by the use of forest management practices aiming to gradually promote a modification of vegetation composition towards less flammable deciduous species. This would increase the winter albedo (due to the absence of leaf) and the summer evapotranspiration (higher for broadleaf trees than for needleleaf trees), which would cool and counteract regional warming, and would improve the resilience of forests to fire and climatic changes. Finally, land use explained Holocene BB only in southernmost European boreal regions (H3).

ACKNOWLEDGEMENTS

This article is a contribution to the PAGES Global Paleofire Working Group 2 (GPWG2). We thank those people who have made this analysis possible through their contribution to the Global Charcoal Database and to the Neotoma Database. We are grateful to André Viau for sharing North American climate data with us. Financial support for CM was provided by the Lund University Centre for Carbon Cycle and Climate Interaction (LUCCI, VR Linnaeus Grant 2007-2018, 2007-8228-54790-23). Furthermore, JOK and BASD were supported by the European Research Council (COEVOLVE, 313797). Finally, CC and OB were supported by the European Commission through the IRSES Program NewForests (PIRSES-GA-2013-612645).

ORCID

REFERENCES

Aakala, T., Pasanen, L., Helama, S., Vakkari, V., Drobyshev, I., Seppa, H., ... Holmstrom, L. (2018). Multiscale variation in drought controlled historical forest fire activity in the boreal forests of eastern Fennoscandia. *Ecological Monographs*, 88, 74–91. https://doi.org/10.1002/ecm.1276

- Abbott, B. W., Jones, J. B., Schuur, E. A. G., Chapin, F. S. III, Bowden, W. B., Bret-Harte, M. S., ... Zimov, S. (2016). Biomass offsets little or none of permafrost carbon release from soils, streams, and wildfire: An expert assessment. *Environmental Research Letters*, 11, 1–13. https://doi.org/10.1088/1748-9326/11/3/034014
- Akaike, H. (1973). Information theory and an extension of the maximum likelihood principle. In B. N. Petrov & F. Csaki (Eds.), Second International Symposium on Information Theory (pp. 267–281). Budapest, Hungary: Akademinai Kiado.
- Alenius, T., Mikkola, E., & Ojala, A. E. K. (2008). History of agriculture in Mikkeli Orijärvi, eastern Finland as reflected by palynological and archaeological data. Vegetation History and Archaeobotany, 17, 171– 183. https://doi.org/10.1007/s00334-007-0099-5
- Anderson, D. R. (2008). Model based inference in the life sciences: A primer on evidence. New York, NY: Springer.
- Avizinis, J., & Webb, T. (1985). The computer file of modern pollen and climatic data at Brown University. Providence, RI: Dep. of Geol. Sci., Brown Univ.
- Bakke, J., Lie, Ø., Dahl, S. O., Nesje, A., & Bjune, A. E. (2008). Strength and spatial patterns of the Holocene wintertime westerlies in the NE Atlantic region. *Global and Planetary Change*, 60, 28–41. https://doi. org/10.1016/j.gloplacha.2006.07.030
- Bergeron, Y., Cyr, D., Girardin, M. P., & Carcaillet, C. (2010). Will climate change drive 21st century burn rates in Canadian boreal forest outside of its natural variability: Collating global climate model experiments with sedimentary charcoal data. *International Journal of Wildland Fire*, 19, 1127–1139. https://doi.org/10.1071/WF09092
- Bergstrom, I., Makela, S., Kankaala, P., & Kortelainen, P. (2007). Methane efflux from littoral vegetation stands of southern boreal lakes: An upscaled regional estimate. *Atmospheric Environment*, 41, 339–351. https://doi.org/10.1016/j.atmosenv.2006.08.014
- Binney, H. A., Gething, P. W., Nield, J. M., Sugita, S., & Edwards, M. E. (2011). Tree line identification from pollen data: Beyond the limit? *Journal of Biogeography*, 38, 1792–1806. https://doi.org/10.1111/j. 1365-2699.2011.02507.x
- Blarquez, O., Ali, A. A., Girardin, M. P., Grondin, P., Fréchette, B., Bergeron, Y., & Hély, C. (2015). Regional paleofire regimes affected by non-uniform climate, vegetation and human drivers. *Scientific Reports*, 5, 13356. https://doi.org/10.1038/srep13356
- Blarquez, O., Talbot, J., Paillard, J., Lapointe-Elmrabti, L., Pelletier, N., & Gates St-Pierre, C. (2018). Late Holocene influence of societies on the fire regime in southern Québec temperate forests. *Quaternary Science Reviews*, 180, 63–74. https://doi.org/10.1016/j.quascirev. 2017.11.022
- Blarquez, O., Vannière, B., Marlon, J. R., Daniau, A.-L., Power, M. J., Brewer, S., & Bartlein, P. J. (2014). Paleofire: An R package to analyse sedimentary charcoal records from the Global Charcoal Database to reconstruct past biomass burning. *Computers & Geosciences*, 72, 255–261. https://doi.org/10.1016/j.cageo.2014.07.020
- Bond-Lamberty, B., Peckham, S. D., Ahl, D. E., & Gower, S. T. (2007). Fire as the dominant driver of central Canadian boreal forest carbon balance. *Nature*, 450, 89–92. https://doi.org/10.1038/nature06272
- Bradshaw, R. H. W., Lindbladh, M., & Hannon, G. E. (2010). The role of fire in southern Scandinavian forests during the late Holocene. *International Journal of Wildland Fire*, 19, 1040–1049. https://doi.org/10. 1071/WF09108
- Bronk Ramsey, C. (2001). Development of the radiocarbon program OxCal. *Radiocarbon*, 43, 355–363.
- Brown, K. J., & Giesecke, T. (2014). Holocene fire disturbance in the boreal forest of central Sweden. *Boreas*, 43, 639–651. https://doi.org/10.1111/bor.12056
- Brubaker, L. B., Higuera, P. E., Rupp, T. S., Olson, M. A., Anderson, P. M., & Hu, F. S. (2009). Linking sediment-charcoal records and ecological modeling to understand causes of fire-regime change in boreal forests. *Ecology*, 90, 1788–1801. https://doi.org/10.1890/08-0797.1

- Calvo, E., Grimalt, J., & Jansen, E. (2002). High resolution U37^K sea surface temperature reconstruction in the Norwegian Sea during the Holocene. *Quaternary Science Reviews*, *2*1, 1385–1394. https://doi.org/10.1016/S0277-3791(01)00096-8
- Carcaillet, C., Bergeron, Y., Richard, P. J. H., Fréchette, B., Gauthier, S., & Prairie, Y. T. (2001). Change of fire frequency in the eastern Canadian boreal forests during the Holocene: Does vegetation composition or climate trigger the fire regime? *Journal of Ecology*, 89, 930–946. https://doi.org/10.1111/j.1365-2745.2001.00614.x
- Carcaillet, C., Bergman, I., Delorme, S., Hornberg, G., & Zackrisson, O. (2007). Long-term fire frequency not linked to prehistoric occupations in northern Swedish boreal forest. *Ecology*, 88, 465–477. https://doi.org/10.1890/0012-9658(2007)88[465:LFFNLT]2.0.CO;2
- Carcaillet, C., & Richard, P. J. H. (2000). Holocene changes in seasonal precipitation highlighted by fire incidence in eastern Canada. *Climate Dynamics*, 16, 549–559. https://doi.org/10.1007/s003820000062
- Carcaillet, C., Richard, P. J. H., Bergeron, Y., Fréchette, B., & Ali, A. A. (2010). Resilience of the boreal forest in response to fire-frequency changes during the Holocene assessed by pollen diversity and population dynamics. *International Journal of Wildland Fire*, 19, 1026–1039.
- Chen, H. Y. H., Vasiliauskas, S., Kayahara, G. J., & Ilisson, T. (2009). Wild-fire promotes broadleaves and species mixture in boreal forest. Forest Ecology and Management, 257, 343–350. https://doi.org/10.1016/j.foreco.2008.09.022
- Clear, J. L., Molinari, C., & Bradshaw, R. H. W. (2014). Holocene fire in Fennoscandia and Denmark. *International Journal of Wildland Fire*, 23, 781–789. https://doi.org/10.1071/WF13188
- R Core Team (2016). R: A language and environment for statistical computing. Vienna, Austria: R Foundation for Statistical Computing. Retrived from https://www.R-project.org
- Daniau, A. L., Bartlein, P., Harrison, S., Prentice, I., Brewer, S., Friedlingstein, P., ... Zhang, Y. (2012). Predictability of biomass burning in response to climate changes. *Global Biogeochemical Cycles*, 26, GB4007. https://doi.org/10.1029/2011GB004249
- D'Antonio, C. M., & Vitousek, P. M. (1992). Biological invasions by exotic grasses, the grass/fire cycle, and global change. *Annual Review of Ecology and Systematics*, 23, 63–87. https://doi.org/10.1146/annure v.es.23.110192.000431
- Davis, R. B., & Jacobson, G. L. Jr (1985). Late glacial and early Holocene landscapes in northern New England and adjacent areas of Canada. *Quaternary Research*, 23, 341–368. https://doi.org/10.1016/0033-5894(85)90040-7
- Davis, M. B., Schwartz, M. W., & Woods, K. (1991). Detecting a species limit from pollen in sediments. *Journal of Biogeography*, 18, 653–668.
 https://doi.org/10.2307/2845547
- Drobyshev, I., Niklasson, M., Angelstam, P., & Majewski, P. (2004). Testing for anthropogenic influence on fire regime for a 600-year period in the Jaksha area, Komi Republic, East European Russia. *Canadian Journal of Forest Research*, 34, 2027–2036. https://doi.org/10.1139/x04-081
- Dyke, A. S. (2004). An outline of North American deglaciation with emphasis on central and northern Canada. In J. Ehlers & P. L. Gibbard (Eds.), *Quaternary glaciations Extant and chronology* (pp. 373–424). Amsterdam, The Netherlands: Elsevier Science and Technology
- FAO Food and Agriculture Organization (2001). Global ecological zoning for the global forest resources assessment 2000 – main report. FAO Forestry Paper 140, Rome, Italy.
- Fastie, C. L., Lloyd, A. H., & Doak, P. (2002). Fire history and post–fire forest development in an upland watershed of interior Alaska. *Journal* of Geophysical Research, 107, 8150.
- Flannigan, M., Krawchuk, M., de Groot, W., Wotton, B., & Gowman, L. (2009). Implications of changing climate for global wildland fire. *International Journal of Wildland Fire*, 18, 483–507.

- Flannigan, M., Stocks, B., Turetsky, M., & Wotton, M. (2009). Impacts of climate change on fire activity and fire management in the circumboreal forest. *Global Change Biology*, *15*, 549–560.
- Flessa, K. W., Jackson, S. T., Aber, J. D., Arthur, M. A., Crane, P. R., Erwin, D. H., ... Reichman, O. J. (2005). The geological record of ecological dynamics: Understanding the biotic effects of future environmental change. Washington, DC: National Academies Press.
- Gauthier, S., Bernier, P., Kuuluvainen, T., Shvidenko, A. Z., & Schepaschenko, D. G. (2015). Boreal forest health and global change. Science, 349, 819–822. https://doi.org/10.1126/science.aaa9092
- Gavin, D. G., Hallett, D. J., Hu, F. S., Lertzman, K. P., Prichard, S. J., Brown, K. J., ... Peterson, D. L. (2007). Forest fire and climate change in western North America: Insights from sediment charcoal records. Frontiers in Ecology and the Environment, 5, 499–506. https://doi.org/ 10.1890/060161
- Girardin, M. P., Ali, A. A., Carcaillet, C., Blarquez, O., Hély, C., Terrier, A., ... Bergeron, Y. (2013). Vegetation limits the impact of a warm climate on boreal wildfires. New Phytologist, 199, 1001–1011. https://doi.org/10.1111/nph.12322
- Girardin, M. P., Ali, A. A., Carcaillet, C., Mudelsee, M., Drobyshev, I., Hély, C., & Bergeron, Y. (2009). Heterogeneous response of circumboreal wildfire risk to climate change since the early 1900s. Global Change Biology, 15, 2751–2769. https://doi.org/10.1111/j.1365-2486.2009. 01869 x
- Granström, A. (2001). Fire management for biodiversity in the European boreal forest. *Scandinavian Journal of Forest Research*, 16, 62–69. https://doi.org/10.1080/028275801300090627
- Granström, A., & Niklasson, M. (2008). Potentials and limitations for human control over historic fire regimes in the boreal forest. *Philo-sophical Transactions of the Royal Society B: Biological Sciences*, 363, 2353–2358. https://doi.org/10.1098/rstb.2007.2205
- Greisman, A., & Gaillard, M.-J. (2009). The role of climate variability and fire in early and mid-Holocene forest dynamics of southern Sweden. *Journal of Quaternary Science*, 24, 593–611. https://doi.org/10.1002/igs.1241
- Grömping, U. (2006). Relative importance for linear regression in R: The package relaimpo. *Journal of Statistical Software*, 17, 1–27.
- Guiot, J. (1990). Methodology of paleoclimate reconstruction from pollen in France. Palaeogeography, Palaeoclimatology, Palaeoecology, 80, 49– 69.
- Halme, P., Allen, K. A., Auninis, A., Bradshaw, R. H. W., Brumelis, G., Cada, V., ... Zin, E. (2013). Challenges of ecological restoration: Lessons from forests in northern Europe. *Biological Conservation*, 167, 248–256. https://doi.org/10.1016/j.biocon.2013.08.029
- Hammarlund, D., Barnekow, L., Birks, H. J. B., Buchardt, B., & Edwards, T. W. D. (2002). Holocene changes in atmospheric circulation recorded in the oxygen-isotope stratigraphy of lacustrine carbonates from northern Sweden. *Holocene*, 12, 39–351. https://doi.org/10.1191/0959683602hl548rp
- Hammarlund, D., Björck, S., Buchardt, B., Israelson, C., & Thomsen, C. T. (2003). Rapid hydrological changes during the Holocene revealed by stable isotope records of lacustrine carbonates from Lake Igelsjön, southern Sweden. *Quaternary Science Reviews*, 22, 253–370. https://doi.org/10.1016/S0277-3791(02)00091-4
- Hawthorne, D., Courtney Mustaphi, C. J., Aleman, J. C., Blarquez, O., Colombaroli, D., Daniau, A.-L., ... Muriukip, R. M. (2017). Global Modern Charcoal Dataset (GMCD): A tool for exploring proxy-fire linkages and spatial patterns of biomass burning. *Quaternary International*. In press. https://doi.org/10.1016/j.quaint.2017.03.046
- Higuera, P. E., Brubaker, L. B., Anderson, P. M., Hu, F. S., & Brown, T. A. (2009). Vegetation mediated the impacts of post-glacial climate change on fire regimes in the south-central Brooks Range, Alaska. *Ecological Monographs*, 79, 201–219. https://doi.org/10.1890/07-2019.1

- Holm, S. (1979). A simple sequentially rejective multiple test procedure. Scandinavian Journal of Statistics, 6, 65–70.
- Hu, F. S., Brubaker, L. B., Gavin, D. G., Higuera, P. E., Lynch, J. A., Rupp, T. S., & Tinner, W. (2006). How climate and vegetation influence the fire regime of the Alaskan boreal biome: The Holocene perspective. Mitigation and Adaptation Strategies for Global Change, 11, 829–846. https://doi.org/10.1007/s11027-005-9015-4
- IPCC (2014). Intergovernmental Panel on Climate Change 2014: Synthesis report. In Core Writing Team, R. K. Pachauri, & L. A. Meyer (Eds.),
 Contribution of Working Groups I, II and III to the Fifth Assessment Report of the Intergovernmental Panel on Climate Change (pp. 151).
 Geneva. Switzerland: IPCC.
- Jackson, S. T., & Williams, J. W. (2004). Modern analogs in quaternary paleoecology: Here today, gone yesterday, gone tomorrow? Annual Review of Earth and Planetary Sciences, 32, 495–537. https://doi.org/ 10.1146/annurev.earth.32.101802.120435
- Johnstone, J. F., Hollingsworth, T. N., Chapin, F. S., & Mack, M. C. (2010). Changes in fire regime break the legacy lock on successional trajectories in Alaskan boreal forest. *Global Change Biology*, 16, 1281–1295. https://doi.org/10.1111/j.1365-2486.2009.02051.x
- Jones, C. S. (2011). Holocene stand-scale forest dynamics of the British Isles. Ph.D. Thesis, University of Liverpool, Liverpool, UK.
- Kaplan, J. O., Krumhardt, K. M., Ellis, E. C., Ruddiman, W. F., Lemmen, C., & Goldewijk, K. (2011). Holocene carbon emissions as a result of anthropogenic land cover change. *Holocene*, 21, 775–791. https://doi.org/10.1177/0959683610386983
- Kaplan, J. O., Krumhardt, K. M., & Zimmermann, N. (2009). The prehistoric and preindustrial deforestation of Europe. *Quaternary Science Review*, 28, 3016–3034. https://doi.org/10.1016/j.quascirev.2009.09.028
- Kasischke, E. S., & Stocks, B. J. (2000). Fire, climate change, and carbon cycling in the boreal forest. Ecological Studies 138. New York, NY: Springer-Verlag.
- Kasischke, E. S., Verbyla, D. L., Rupp, T. S., McGuire, A. D., Murphy, K.
 A., Jandt, R., ... Turetsky, M. R. (2010). Alaska's changing fire regime —Implications for the vulnerability of its boreal forests. *Canadian Journal of Forest Research*, 40, 1313–1324.
- Kultti, S., Mikkola, K., Virtanen, T., Timonen, M., & Eronen, M. (2006).
 Past changes in the Scots pine forest line and climate in Finnish Lapland: A study based on megafossils, lake sediments, and GIS-based vegetation and climate data. *Holocene*, 16, 381–391. https://doi.org/10.1191/0959683606hl934rp
- Lagerås, P. (2000). Järnålderns odlingssystem och landskapets långsiktiga förändringar. In P. Lagerås (Ed.), Arkeologi och paleoekologi i sydvästra Småland: Tio artiklar från Hamnedaprojektet (pp. 167–229). Lund, Sweden: Avd. för arkeologiska undersökningar Riksantikvarieämbetet.
- Lehsten, V., de Groot, W. J., Flannigan, M., George, C., Harmand, P., & Balzter, H. (2014). Wildfires in boreal ecoregions: Evaluating the power law assumption and intra-annual and interannual variations. Journal of Geophysical Research Biogeosciences, 119, 14–23. https://doi.org/10.1002/2012JG002252
- Lindbladh, M., Niklasson, M., & Nilsson, S. G. (2003). Long-time record of fire and open canopy in a high biodiversity forest in southeast Sweden. *Biological Conservation*, 114, 231–243. https://doi.org/10.1016/ S0006-3207(03)00043-0
- Lisitsyna, O. V., Giesecke, T., & Hicks, S. (2011). Exploring pollen percentage threshold values as an indication for the regional presence of major European trees. Review of Palaeobotany and Palynology, 166, 311–324. https://doi.org/10.1016/j.revpalbo.2011.06.004
- Lynch, J. A., Clark, J. S., Bigelow, N. H., Edwards, M. E., & Finney, B. P. (2003). Geographic and temporal variations in fire history in boreal ecosystems of Alaska. *Journal of Geophysical Research*, 107, 8152. https://doi.org/10.1029/2001JD000332
- Marlon, J. R., Bartlein, P. J., Carcaillet, C., Gavin, D. G., Harrison, S. P., Higuera, P. E., ... Prentice, I. C. (2008). Climate and human influences

- on global biomass burning over the past two millennia. *Nature Geoscience*, 1, 697–701.
- Marlon, J. R., Bartlein, P. J., Daniau, A.-L., Harrison, S. P., Maezumi, S. Y., Power, M. J., ... Vanniére, B. (2013). Global biomass burning: A synthesis and review of Holocene paleofire records and their controls. Quaternary Science Review, 65, 5–25. https://doi.org/10.1016/j.quascirev.2012.11.029
- Marlon, J. R., Kelly, R., Daniau, A.-L., Vannière, B., Power, M. J., Bartlein, P., ... Zhihai, T. (2016). Reconstructions of biomass burning from sediment-charcoal records to improve data-model comparisons. *Biogeosciences*, 13, 3225–3244. https://doi.org/10.5194/bg-13-3225-2016
- Mauri, A., Davis, B. A. S., Collins, P. M., & Kaplan, J. O. (2015). The climate of Europe during the Holocene: A gridded pollen-based reconstruction and its multi-proxy evaluation. *Quaternary Science Reviews*, 112, 109–127. https://doi.org/10.1016/j.quascirev.2015.01.013
- Molinari, C., Lehsten, V., Bradshaw, R. H. W., Power, M. J., Harmand, P., Arneth, A., ... Sykes, M. T. (2013). Exploring potential drivers of European biomass burning over the Holocene: A data-model analysis. *Global Ecology and Biogeography*, 22, 1248–1260. https://doi.org/10. 1111/geb.12090
- Natcher, D. C., Calef, M., Huntington, O., Trainor, S., Huntington, H. P., DeWilde, L., ... Chapin, F. S. III (2007). Factors contributing to the cultural and spatial variability of landscape burning by native peoples of interior Alaska. *Ecology and Society*, 12, 1–12. https://doi.org/10. 5751/ES-01999-120107
- Niklasson, M., & Granström, A. (2000). Numbers and sizes of fires: Long term spatially explicit fire history in a Swedish boreal landscape. *Ecology*, 81, 1484–1499. https://doi.org/10.1890/0012-9658(2000)081 [1484:NASOFLI2.0.CO:2
- Olsson, F., Gaillard, M.-J., Lemdahl, G., Greisman, A., Lanos, P., Marguerie, D., ... Wäglind, J. (2010). A continuous record of fire covering the last 10500 calendar years from southern Sweden: The role of climate and human activities. *Palaeogeography, Palaeoclimatology, Palaeoecology*, 291, 128–141. https://doi.org/10.1016/j.palaeo.2009.07.013
- Overpeck, J. T., Webb, T., & Prentice, I. C. (1985). Quantitative interpretation of fossil pollen spectra e dissimilarity coefficients and the method of modern analogs. *Quaternary Research*, 23, 87e108.
- Pardoe, H. S. (2001). The representation of taxa in surface pollen spectra on alpine and sub-alpine glacier forelands in southern Norway. Review of Palaeobotany and Palynology, 117, 63–78. https://doi.org/10.1016/ S0034-6667(01)00077-X
- Parisien, M.-A., Miller, C., Parks, S. A., DeLancey, E. R., Robinne, F.-N., & Flannigan, M. D. (2016). The spatially varying influence of humans on fire probability in North America. *Environmental Research Letters*, 11, 075005. https://doi.org/10.1088/1748-9326/11/7/075005
- Pitkänen, A., Huttunen, P., Jungner, H., & Tolonen, K. (2002). A 10 000 year local forest fire history in a dry heath forest site in eastern Finland, reconstructed from charcoal layer records of a small mire. *Canadian Journal of Forest Research*, 32, 1875–1880.
- Power, M. J., Marlon, J., Ortiz, N., Bartlein, P. J., Harrison, S. P., Mayle, F. E., ... Zhang, J. H. (2008). Changes in fire regimes since the Last Glacial Maximum: An assessment based on a global synthesis and analysis of charcoal data. *Climate Dynamics*, 30, 887–907. https://doi.org/10.1007/s00382-007-0334-x
- Prentice, I. C., Guiot, J., Huntley, B., Jolly, D., & Cheddadi, R. (1996). Reconstructing biomes from palaeoecological data: A general method and its application to European pollen data at 0 and 6 ka. Climate Dynamics, 12, 185–194. https://doi.org/10.1007/BF00211617
- Rogers, B. M., Soja, A. J., Goulden, M. L., & Randerson, J. T. (2015). Influence of tree species on continental differences in boreal fires and climate feedbacks. *Nature Geoscience*, 8, 228–234. https://doi.org/10.1038/ngeo2352
- Rolstad, J., Blanck, Y.-L., & Storaunet, K. O. (2017). Fire history in a western Fennoscandian boreal forest as influenced by human land use

- and climate. *Ecological Monographs*, 87, 219–245. https://doi.org/10. 1002/ecm.1244
- Rosén, P., Segerström, U., Eriksson, L., Renberg, I., & Birks, H. J. B. (2001). Holocene climatic change reconstructed from diatoms, chironomids, pollen and near-infrared spectroscopy at an alpine lake (Sjuodjijaure) in northern Sweden. *Holocene*, 11, 551–562. https://doi.org/10.1191/095968301680223503
- Sanderson, E. W., Jaiteh, M., Levy, M. A., Redford, K. H., Wannebo, A. V.,
 & Woolmer, G. (2002). The human footprint and the last of the wild.
 BioScience, 52, 891–904. https://doi.org/10.1641/0006-3568(2002)
 052[0891:THFATL]2.0.CO;2
- Scharlemann, J. P. W., Tanner, E. V. J., Hiederer, R., & Kapos, V. (2014). Global soil carbon: Understanding and managing the largest terrestrial carbon pool. *Carbon Management*, 5, 81–91. https://doi.org/10.4155/cmt.13.77
- Segerström, U., & Emanuelsson, M. (2002). Extensive forest grazing and hay-making on mires. Vegetation changes in south-central Sweden due to land use since Medieval times. Vegetation History and Archaeobotany, 11, 181–190.
- Segertröm, U., Bradshaw, R. H. W., Hörnberg, G., & Bohlin, E. (1994).
 Disturbance history of a swamp forest refuge in Northern Sweden.
 Biological Conservation, 68, 189–196. https://doi.org/10.1016/0006-3207(94)90350-6
- Seppä, H., & Birks, H. J. B. (2001). July mean temperature and annual precipitation trends during the Holocene in the Fennoscandian treeline area: Pollen-based climate reconstructions. *Holocene*, 11, 527–539. https://doi.org/10.1191/095968301680223486
- Seppä, H., Bjune, A. E., Telford, R. J., Birks, H. J. B., & Veski, S. (2009).
 Last 9000 years of temperature variability in Northern Europe. Climate of the past, 5, 523–535.
- Soja, A. J., Tchebakova, N. M., French, N. H. F., Flannigan, M. D., Shugart, H. H., Stocks, B. J., ... Stackhouse, P. W. (2007). Climate-induced boreal forest change: Predictions versus current observations. Global and Planetary Change, 56, 274–296. https://doi.org/10.1016/j.gloplacha.2006.07.028
- Stocks, B. J., Mason, J. A., Todd, J. B., Bosch, E. M., Wotton, B. M., Amiro, B. D., ... Skinner, W. R. (2003). Large forest fires in Canada, 1959–1997. Journal of Geophysical Research, 108, 1–12. https://doi. org/10.1029/2001JD000484
- Stuiver, M., Reimer, P. J., Bard, E., Beck, J. W., Burr, G. S., Hughen, K. A., ... Spurk, M. (1998). INTCAL98 radiocarbon age calibration, 24000–0 cal BP. *Radiocarbon*, 40, 1041–1083. https://doi.org/10.1017/ S0033822200019123
- Sugita, S. (2007). Theory of quantitative reconstruction of vegetation I:

 Pollen from large sites REVEALS regional vegetation composition.

 Holocene, 17, 229–241. https://doi.org/10.1177/0959683607075837
- Veraverbeke, S., Rogers, B. M., Goulden, M. L., Jandt, R. R., Miller, C. E., Wiggins, E. B., & Randerson, J. T. (2017). Lightning as a major driver of recent large fire years in North American boreal forests. *Nature Climate Change*, 7, 529–534. https://doi.org/10.1038/nclimate3329
- Viau, A. E., & Gajewski, K. (2009). Reconstructing millennial-scale, regional paleoclimates of boreal Canada during the Holocene. *Journal of Climate*, 22, 316–330. https://doi.org/10.1175/2008JCLI2342.1

- Viau, A. E., Gajewski, K., Sawada, M. C., & Fines, P. (2006). Millennial-scale temperature variations in North America during the Holocene. Journal of Geophysical Research, 111, D09102. https://doi.org/10.1029/2005JD006031
- Wallenius, T. H. (2011). Major decline in fires in coniferous forests Reconstructing the phenomenon and seeking for the cause. *Silva Fennica*, 45, 139–155. https://doi.org/10.14214/sf.36
- Ward, P. C., & Mawdsley, W. (2000). Fire management in the boreal forests of Canada. In E. S. Kasischke & B. J. Stocks (Eds.), Fire, climate change, and carbon cycling in the boreal forest (pp. 66–84). New York, NY: Springer.
- Weir, J. M. H., Johnson, E. A., & Miyanishi, K. (2000). Fire frequency and the spatial age mosaic of the mixed-wood boreal forest in western Canada. *Ecological Applications*, 10, 1162–1177. https://doi.org/10. 1890/1051-0761(2000)010[1162:FFATSA]2.0.CO;2
- White Paper Science Team (2015). Vegetation fires and global change: Challenges for concerted international action. In: Planet@Risk (Ed.), A White Paper directed to the United Nations and International Organizations (vol. 3, pp. 45–57). Davos, Switzerland: Global Risk Forum, Davos.
- Williams, J. W., Summers, R. L., & Webb, T. I. I. I. (1998). Applying plant functional types to construct biome maps from eastern North American pollen data: Comparisons with model results. *Quaternary Science Reviews*, 17, 607–628. https://doi.org/10.1016/S0277-3791(98) 00014-6
- Willis, K., & Birks, H. (2006). What is natural? The need for a long-term perspective in biodiversity conservation. Science, 314, 1261–1265. https://doi.org/10.1126/science.1122667
- Zackrisson, O. (1977). Influence of forest fires on the North Swedish boreal forest. *Oikos*, *29*, 22–32. https://doi.org/10.2307/3543289
- Zuur, A. F., Ieno, E. N., Walker, N. J., Saveliev, A. A., & Smith, G. M. (2009). Mixed effects models and extensions in ecology with R. New York, NY: Springer.